# SCREENING REPORT FOR AN ENVIRONMENTAL AUTHORIZATION AS REQUIRED BY THE 2014 EIA REGULATIONS – PROPOSED DEVELOPMENT FOOTPRINT ENVIRONMENTAL SENSITIVITY

**EIA Reference number:** N/A

**Project name:** Erf 301 Hoekwil, Wilderness

**Project title:** Development of primary dwelling with six pods

Date screening report generated: 17/01/2024 11:58:16

**Applicant:** Sean Holmes

Compiler: Eco Route

Compiler signature:

**Application Category:** Transformation of land Indigenous vegetation

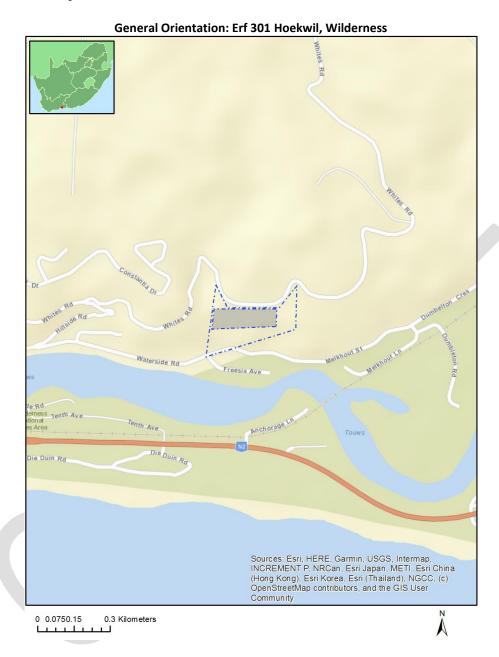


## **Table of Contents**

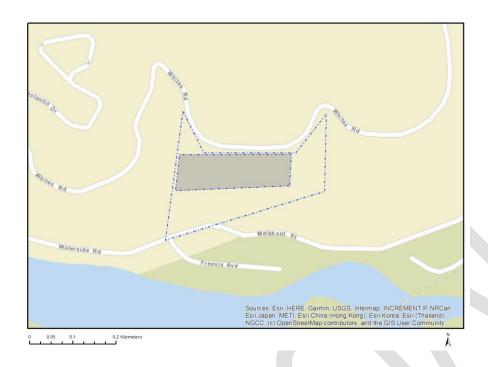
Proposed Project Location	3
Orientation map 1: General location	3
Map of proposed site and relevant area(s)	4
Cadastral details of the proposed site	4
Wind and Solar developments with an approved Environmental Authorisation or applications under consideration within 30 km of the proposed area	4
Environmental Management Frameworks relevant to the application	5
Environmental screening results and assessment outcomes	5
Relevant development incentives, restrictions, exclusions or prohibitions	
Proposed Development Area Environmental Sensitivity	
Specialist assessments identified	6
Results of the environmental sensitivity of the proposed area	8
MAP OF RELATIVE AGRICULTURE THEME SENSITIVITY	
MAP OF RELATIVE ANIMAL SPECIES THEME SENSITIVITY	
MAP OF RELATIVE AQUATIC BIODIVERSITY THEME SENSITIVITY	10
MAP OF RELATIVE ARCHAEOLOGICAL AND CULTURAL HERITAGE THEME SENSITIVITY	11
MAP OF RELATIVE CIVIL AVIATION THEME SENSITIVITY	
MAP OF RELATIVE DEFENCE THEME SENSITIVITY	13
MAP OF RELATIVE PLANT SPECIES THEME SENSITIVITY	14
MAP OF RELATIVE TERRESTRIAL BIODIVERSITY THEME SENSITIVITY	15

## **Proposed Project Location**

## Orientation map 1: General location



## Map of proposed site and relevant area(s)



#### Cadastral details of the proposed site

#### Property details:

No	Farm Name	Farm/ Erf No	Portion	Latitude	Longitude	Property Type
1	HOEKWIL	301	0	33°59'28.96S	22°35'35.24E	Erven

#### Development footprint<sup>1</sup> vertices:

Footprint	Latitude	Longitude
1	33°59'27.26S	22°35'39.05E
1	33°59'29.22S	22°35'38.92E
1	33°59'29.53S	22°35'30.39E
1	33°59'27.27S	22°35'30.7E
1	33°59'27.26S	22°35'39.05E

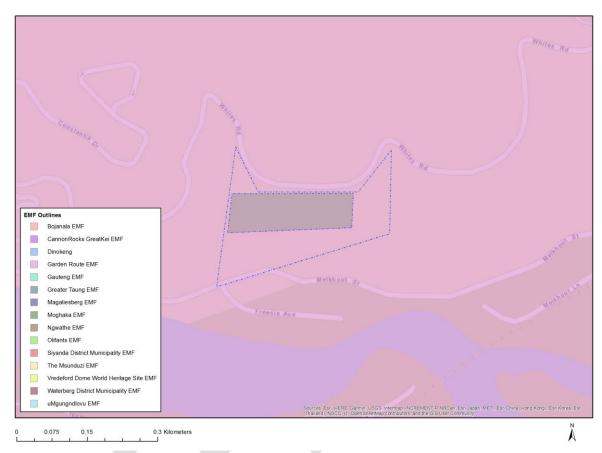
Wind and Solar developments with an approved Environmental Authorisation or applications under consideration within 30 km of the proposed area

No	EIA Reference No	Classification	Status of	Distance from proposed
			application	area (km)

<sup>&</sup>lt;sup>1</sup> "development footprint", means the area within the site on which the development will take place and incudes all ancillary developments for example roads, power lines, boundary walls, paving etc. which require vegetation clearance or which will be disturbed and for which the application has been submitted.

1	14/12/16/3/3/1/1292	Solar PV	Approved	22.6
2	14/12/16/3/3/1/1292/AM1	Solar PV	Approved	22.6

#### Environmental Management Frameworks relevant to the application



Environmental Management Framework	LINK
Garden Route EMF	https://screening.environment.gov.za/ScreeningDownloads/EMF/garden route_finalreport.pdf

## Environmental screening results and assessment outcomes

The following sections contain a summary of any development incentives, restrictions, exclusions or prohibitions that apply to the proposed development footprint as well as the most environmental sensitive features on the footprint based on the footprint sensitivity screening results for the application classification that was selected. The application classification selected for this report is:

Transformation of land | Indigenous vegetation.

#### Relevant development incentives, restrictions, exclusions or prohibitions

The following development incentives, restrictions, exclusions or prohibitions and their implications that apply to this footprint are indicated below.

Incentive, restriction or prohibition	Implication
South African	https://screening.environment.gov.za/ScreeningDownloads/Developmen
Conservation Areas	tZones/SACAD OR 2023 Q3 Metadata.pdf

#### Proposed Development Area Environmental Sensitivity

The following summary of the development footprint environmental sensitivities is identified. Only the highest environmental sensitivity is indicated. The footprint environmental sensitivities for the proposed development footprint as identified, are indicative only and must be verified on site by a suitably qualified person before the specialist assessments identified below can be confirmed.

Theme	Very High sensitivity	High sensitivity	Medium sensitivity	Low sensitivity
Agriculture Theme			X	
Animal Species Theme		X		
Aquatic Biodiversity Theme	Х			
Archaeological and Cultural Heritage Theme				Х
Civil Aviation Theme			X	
Defence Theme				Х
Plant Species Theme			Х	
Terrestrial Biodiversity Theme	X			

#### Specialist assessments identified

Based on the selected classification, and the known impacts associated with the proposed development, the following list of specialist assessments have been identified for inclusion in the assessment report. It is the responsibility of the EAP to confirm this list and to motivate in the assessment report, the reason for not including any of the identified specialist study including the provision of photographic evidence of the footprint situation.

No	Specialist	Assessment Protocol
	assessment	
1	Landscape/Visual Impact Assessment	https://screening.environment.gov.za/ScreeningDownloads/Asse ssmentProtocols/Gazetted_General_Requirement_Assessment_P rotocols.pdf
2	Archaeological and Cultural Heritage Impact Assessment	https://screening.environment.gov.za/ScreeningDownloads/Asse ssmentProtocols/Gazetted_General_Requirement_Assessment_P rotocols.pdf
3	Palaeontology Impact Assessment	https://screening.environment.gov.za/ScreeningDownloads/Asse ssmentProtocols/Gazetted General Requirement Assessment P rotocols.pdf
4	Terrestrial Biodiversity Impact Assessment	https://screening.environment.gov.za/ScreeningDownloads/Asse ssmentProtocols/Gazetted_Terrestrial_Biodiversity_Assessment_ Protocols.pdf
5	Aquatic Biodiversity Impact Assessment	https://screening.environment.gov.za/ScreeningDownloads/Asse ssmentProtocols/Gazetted_Aquatic_Biodiversity_Assessment_Pr otocols.pdf
6	Socio-Economic	https://screening.environment.gov.za/ScreeningDownloads/Asse

Page 6 of 16 <u>Disclaimer applies</u> 17/01/2024

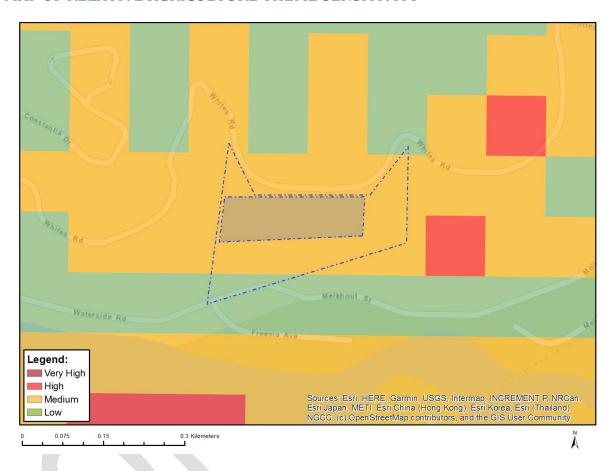
	Assessment	ssmentProtocols/Gazetted General Requirement Assessment P rotocols.pdf
7	Plant Species Assessment	https://screening.environment.gov.za/ScreeningDownloads/AssessmentProtocols/Gazetted_Plant_Species_Assessment_Protocols.pdf
8	Animal Species Assessment	https://screening.environment.gov.za/ScreeningDownloads/Asse ssmentProtocols/Gazetted_Animal_Species_Assessment_Protoco ls.pdf



## Results of the environmental sensitivity of the proposed area.

The following section represents the results of the screening for environmental sensitivity of the proposed footprint for relevant environmental themes associated with the project classification. It is the duty of the EAP to ensure that the environmental themes provided by the screening tool are comprehensive and complete for the project. Refer to the disclaimer.

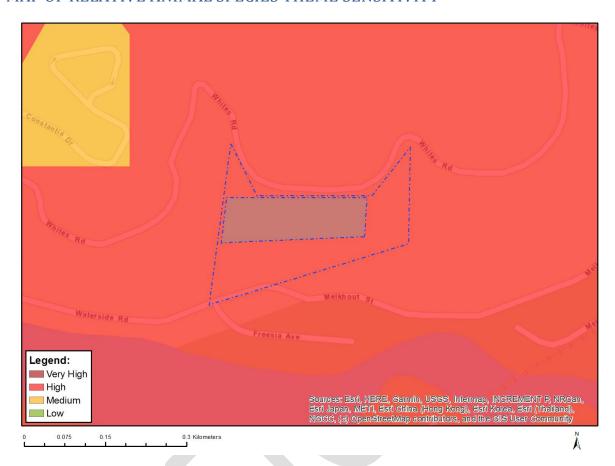
#### MAP OF RELATIVE AGRICULTURE THEME SENSITIVITY



Very High sensitivity	High sensitivity	Medium sensitivity	Low sensitivity
		Χ	

Sensitivity	Feature(s)
Medium	Land capability;06. Low-Moderate/07. Low-Moderate/08. Moderate

#### MAP OF RELATIVE ANIMAL SPECIES THEME SENSITIVITY

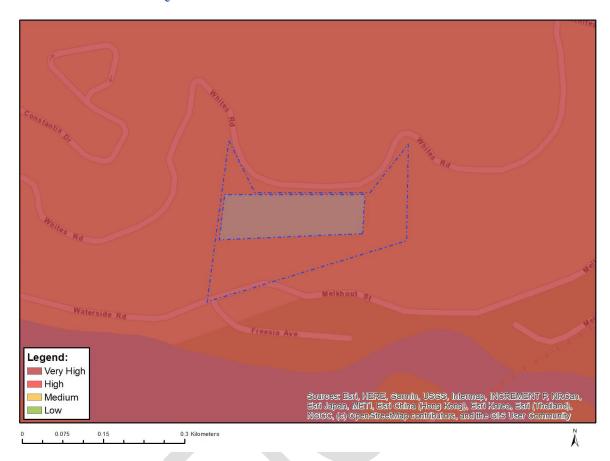


Where only a sensitive plant unique number or sensitive animal unique number is provided in the screening report and an assessment is required, the environmental assessment practitioner (EAP) or specialist is required to email SANBI at <a href="mailto:eiadatarequests@sanbi.org.za">eiadatarequests@sanbi.org.za</a> listing all sensitive species with their unique identifiers for which information is required. The name has been withheld as the species may be prone to illegal harvesting and must be protected. SANBI will release the actual species name after the details of the EAP or specialist have been documented.

Very High sensitivity	High sensitivity	Medium sensitivity	Low sensitivity
	X		

Sensitivity	Feature(s)	
High	Aves-Circus ranivorus	
High	Aves-Stephanoaetus coronatus	
High	Aves-Bradypterus sylvaticus	
High	Aves-Hydroprogne caspia	
Medium	Amphibia-Afrixalus knysnae	
Medium	Insecta-Aloeides thyra orientis	
Medium	Mammalia-Chlorotalpa duthieae	
Medium	Sensitive species 8	
Medium	Invertebrate-Aneuryphymus montanus	

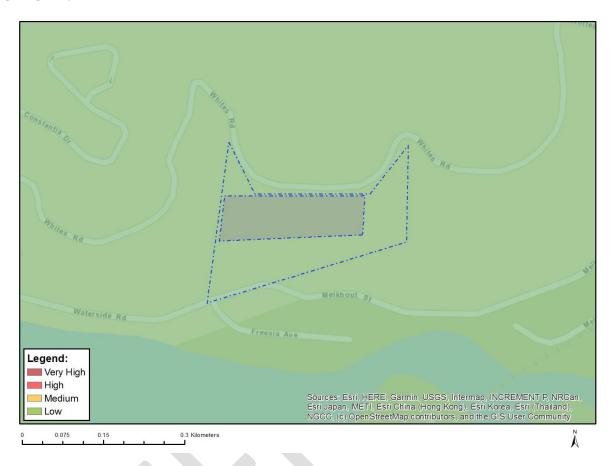
### MAP OF RELATIVE AQUATIC BIODIVERSITY THEME SENSITIVITY



	Very High sensitivity	High sensitivity	Medium sensitivity	Low sensitivity
ſ	Х			

Sensitivity	Feature(s)
Very High	FEPA Subcatchment
Very High	SWSA (SW) _Outeniqua

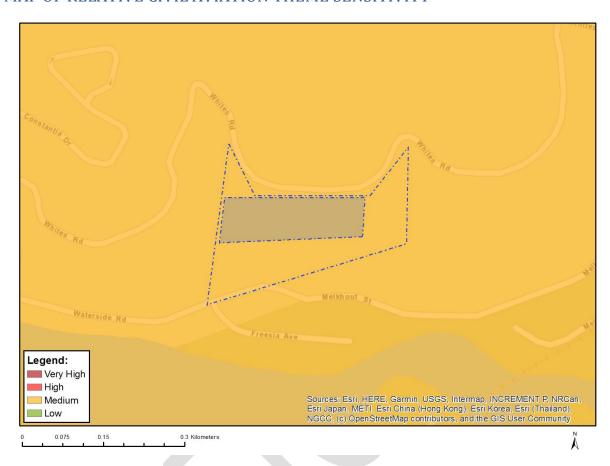
## MAP OF RELATIVE ARCHAEOLOGICAL AND CULTURAL HERITAGE THEME SENSITIVITY



Very High sensitivity	High sensitivity	Medium sensitivity	Low sensitivity
			Χ

Sensitivity	Feature(s)	
Low	Low sensitivity	

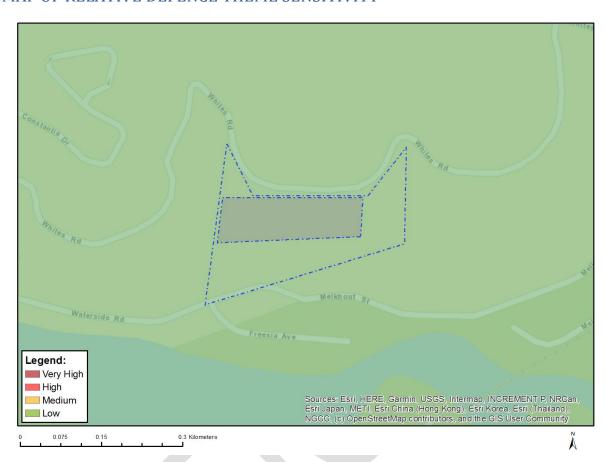
#### MAP OF RELATIVE CIVIL AVIATION THEME SENSITIVITY



Very High sensitivity	High sensitivity	Medium sensitivity	Low sensitivity
		Х	

Sensitivity	Feature(s)
Medium	Between 15 and 35 km from a civil aviation radar
Medium	Between 15 and 35 km from a major civil aviation aerodrome
Medium	Between 8 and 15 km of other civil aviation aerodrome

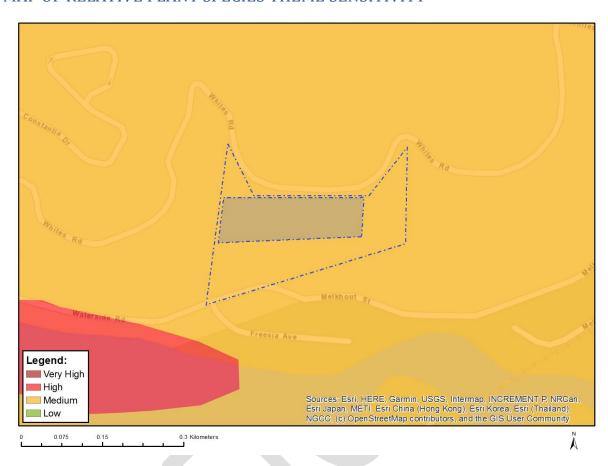
#### MAP OF RELATIVE DEFENCE THEME SENSITIVITY



Very High sensitivity	High sensitivity	Medium sensitivity	Low sensitivity
			Χ

Sensitivity	Feature(s)	
Low	Low Sensitivity	

#### MAP OF RELATIVE PLANT SPECIES THEME SENSITIVITY



Where only a sensitive plant unique number or sensitive animal unique number is provided in the screening report and an assessment is required, the environmental assessment practitioner (EAP) or specialist is required to email SANBI at <a href="mailto:eiadatarequests@sanbi.org.za">eiadatarequests@sanbi.org.za</a> listing all sensitive species with their unique identifiers for which information is required. The name has been withheld as the species may be prone to illegal harvesting and must be protected. SANBI will release the actual species name after the details of the EAP or specialist have been documented.

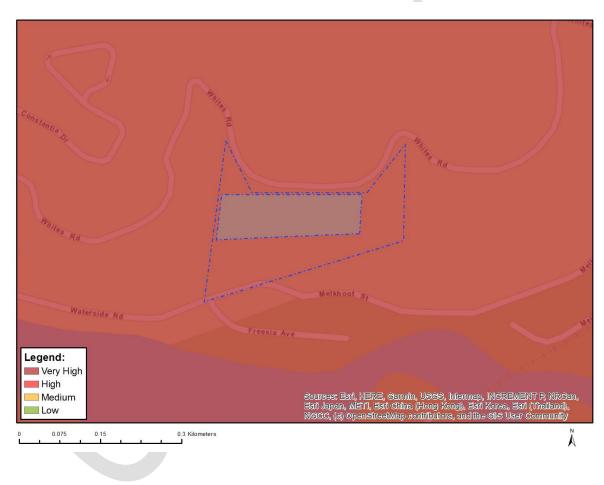
Very High sensitivity	High sensitivity	Medium sensitivity	Low sensitivity
		Х	

Sensitivity	Feature(s)	
Medium	Lampranthus fergusoniae	
Medium	Lampranthus pauciflorus	
Medium	Lebeckia gracilis	
Medium	Leucospermum glabrum	
Medium	Wahlenbergia polyantha	
Medium	Selago burchellii	
Medium	Selago villicaulis	
Medium	Sensitive species 1081	
Medium	Sensitive species 419	
Medium	Erica chloroloma	
Medium	Erica glandulosa subsp. fourcadei	
Medium	Hermannia lavandulifolia	
Medium	Sensitive species 657	

Page 14 of 16

Medium	Sensitive species 1024
Medium	Sensitive species 1032
Medium	Cotula myriophylloides
Medium	Agathosma muirii
Medium	Muraltia knysnaensis
Medium	Nanobubon hypogaeum
Medium	Sensitive species 800
Medium	Erica glumiflora
Medium	Sensitive species 500
Medium	Sensitive species 763
Medium	Diosma passerinoides
Medium	Zostera capensis

#### MAP OF RELATIVE TERRESTRIAL BIODIVERSITY THEME SENSITIVITY



Very High sensitivity	High sensitivity	Medium sensitivity	Low sensitivity
X			

Sensitivity	Feature(s)
Very High	CBA 1: Terrestrial
Very High	FEPA Subcatchment
Very High	SWSA (SW) _Outeniqua
Very High	SANParks (Buffer)_Garden Route National Park
Very High	CR Garden Route Granite Fynbos



Page 16 of 16